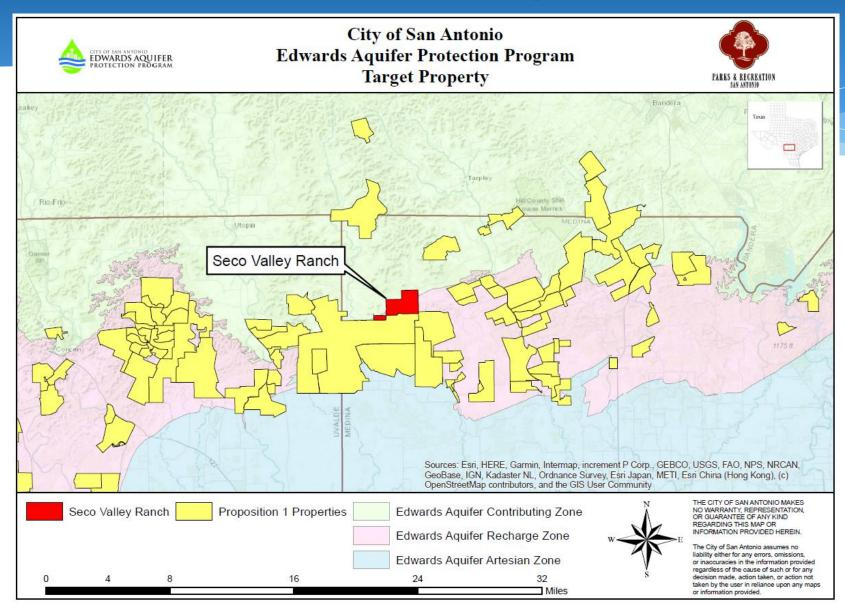


# GREEN SPACES ALLIANCE OF SOUTH TEXAS

Seco Valley Ranch Maverick Springs Ranch

#### Seco Valley Ranch (~1,800+ Acres) Medina County


S P A C E S ALLIANCE



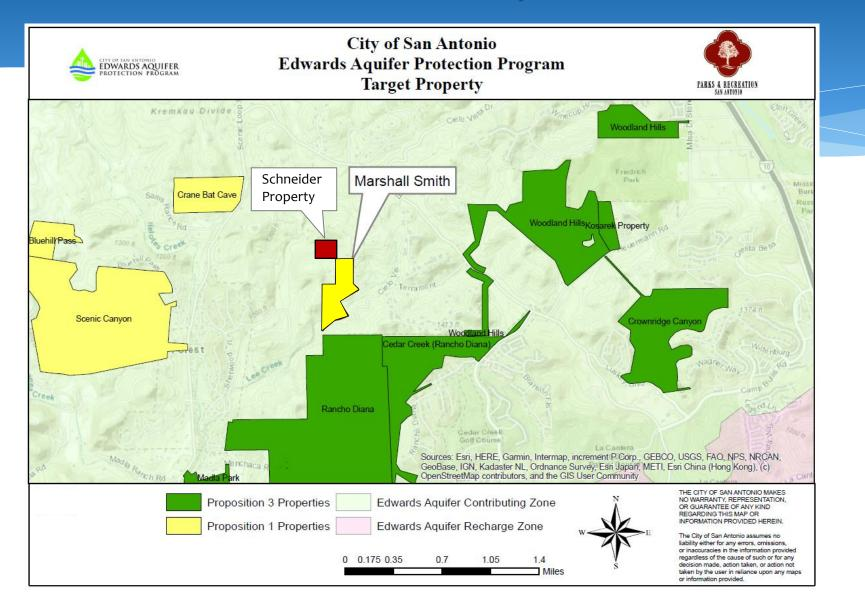


## Seco Valley Ranch (~1,800+ Acres) Medina County

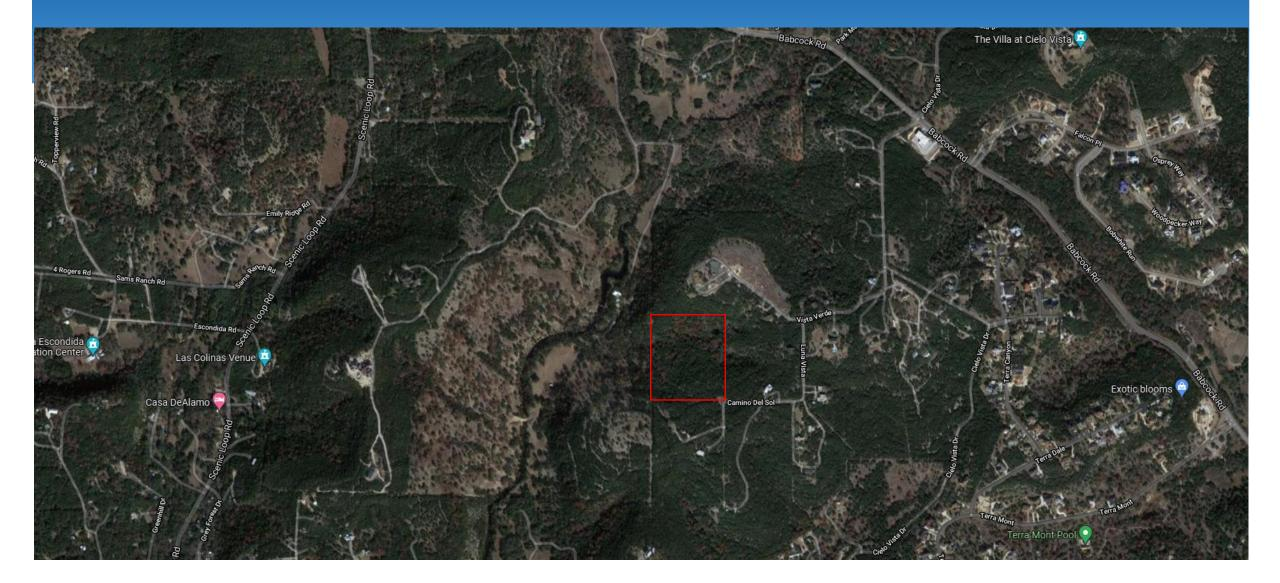
- 1,800+ acres located in Recharge and Contributing Zones
- ➢ Top 20% of SET Model
- Located north of Record Buck Ranch (Seco Sinkhole) and adjacent to Dillingham Ranch in Seco Creek Watershed
- Contains large sinkhole and cave; numerous karst features on the property
- Seeking Stage 1 Consideration













- 15 acres located in Contributing Zone
- ► Top 10% of SET Model
- Located north of Rancho Diana and across the street from 48- acre Marshall Smith Property protected in 2021
- Contains two (2) documented caves; numerous other karst features on the property
- Appraisal completed; Geological assessment reports moderate water quantity and high water quality benefits
- Seeking Stage 2 Consideration





